






View east from Dune lookout





View over Kotuku Lake to Dune Lookout



Bridge detail over Kotuku Lake



Boardwalk through Arapawhiti Cemetery Reserve



Lake Ngarara



Boardwalk around detention pond





Historic interpretation at the entrance to the Historic Arapawhiti Cemetery Reserve







5

Area B

3

7

8

Area A

4

6

Lake Ngarara

Area C

Planting Types

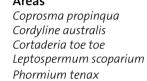


A: Dry Areas Coprosma propinqua Coprosma repens Cordyline australis Cortaderia toe toe Griselinea littoralis Kunzea ericoides

Olearia solandri



B: Damp Transition





C: Damp Areas

Area B

Coprosma propinqua Cordyline australis Cortaderia toe toe Leptospermum scoparium Phormium tenax

Area A

Area B

Waikanae Scientific

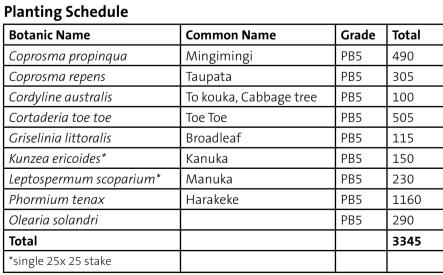
Reserve

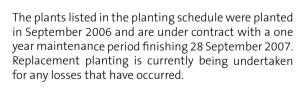
Area A

2

9

1 roxole line 10





Fencing has been constructed with a gate for the new reserve access which will be constructed with the lot development and access roading for Stage 4.



Scale 1:1000 @ A3